
HF 2408: St. Anthony Falls area geophysical study



Testimony: Colleen O'Connor Toberman

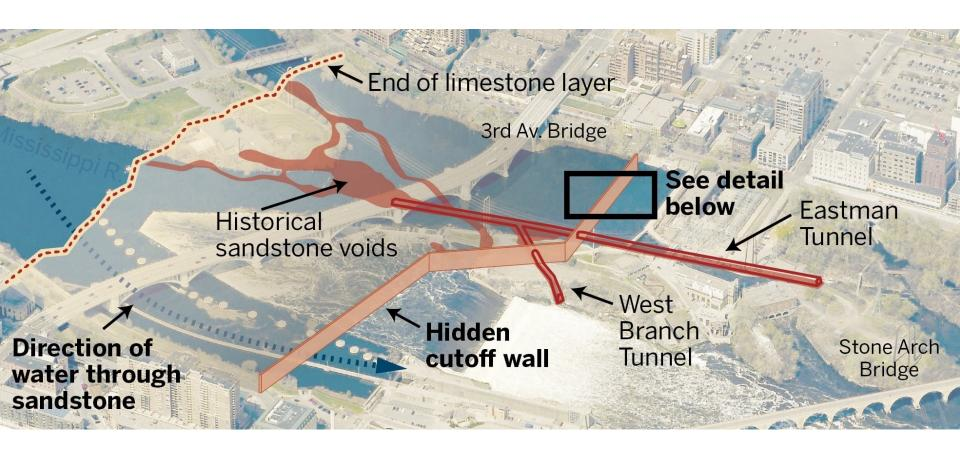
Land Use & Planning Director, Friends of the Mississippi River

Research: Dr. John Anfinson

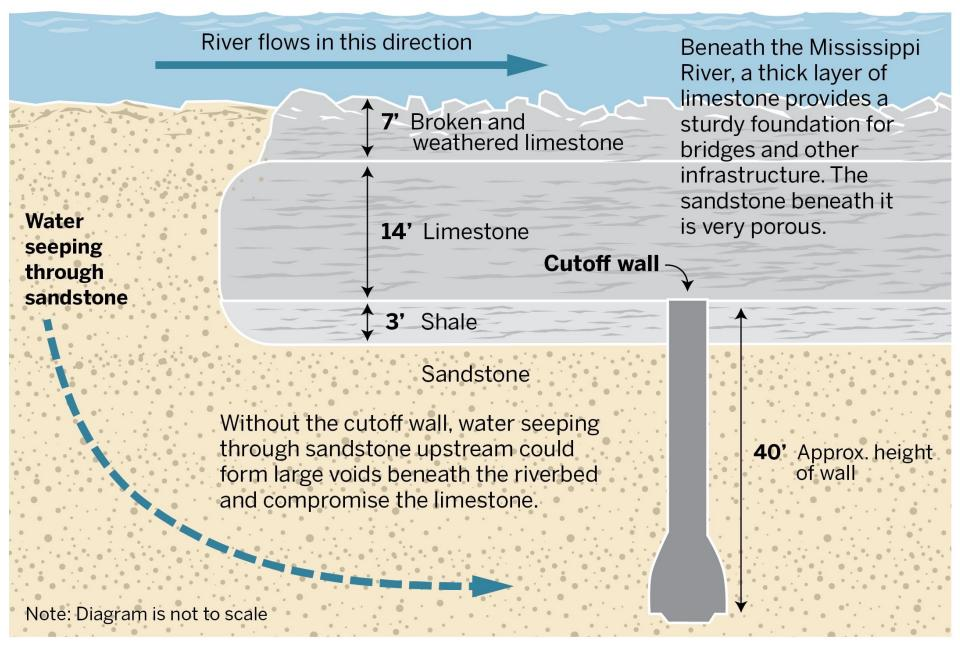
One of several tunnel collapses near St. Anthony Falls (April 1870)



Cutoff wall location and surroundings




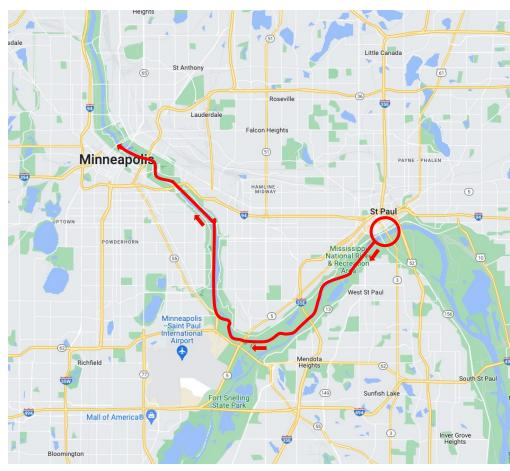
Graphics: *Minneapolis Star Tribune*, August 14, 2021 "Historical, hidden wall protecting St. Anthony Falls draws new scrutiny over its unknown condition." by Eric Roper



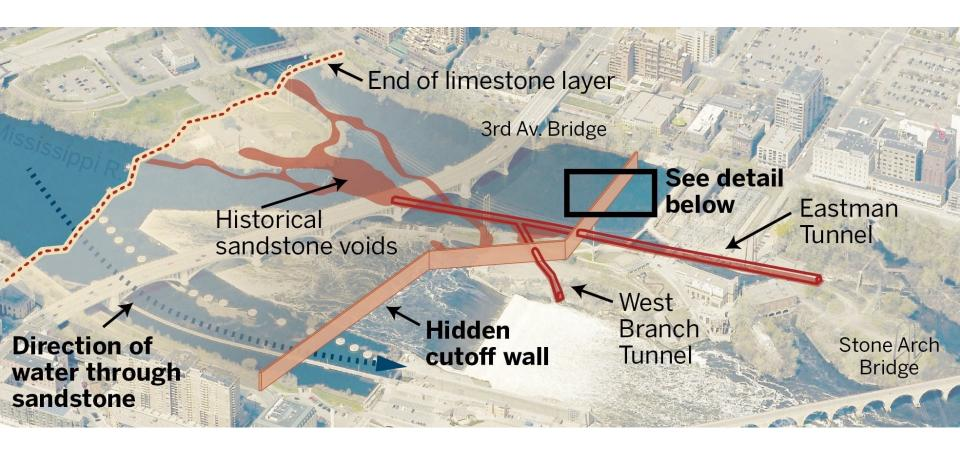
Sources: U.S. Army Corps of Engineers, Pictometry MARK BOSWELL and ERIC ROPER • Star Tribune

Retreat of the Glacial River Warren Falls





Cutoff wall location and surroundings



Graphics: Minneapolis Star Tribune, August 14, 2021

"Historical, hidden wall protecting St. Anthony Falls draws new scrutiny over its unknown condition." by Eric Roper