

# Brooklyn Park TIF & Value Capture Districts

Minnesota House Taxes Committee

April 9, 2024



6<sup>th</sup> largest city in Minnesota



1 in 4 residents were born outside of the US

#### Brooklyn Park, a thriving community inspiring pride where opportunities exist for all!

NOTE: This data is for general reference only. It is not for legal, engineering, or surveying use. Please contact the sources of the information if you desire more details.

Sources: US Census Bureau, American Community Survey, MN Department of Education (MDE), MN Department of Employment and Economic Development (DEED), Minneapolis Association of Realtors, City of Brooklyn Park.

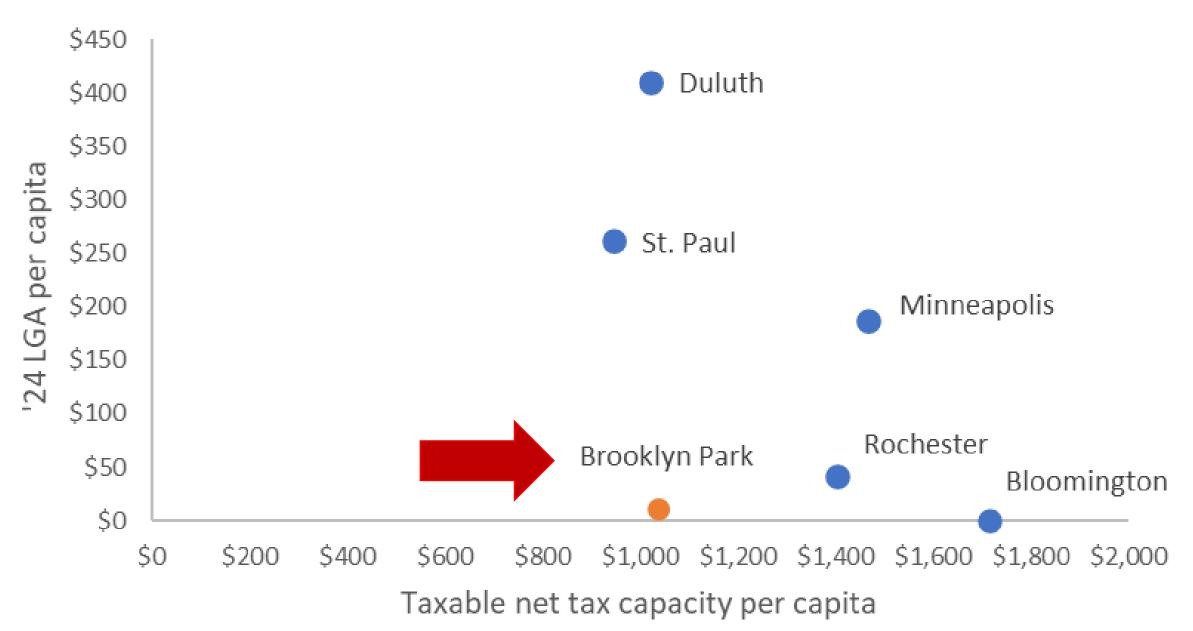


The median age of residents is 35



29% of residents speak a language other than English at home

#### LGA per capita and Taxable Net Tax Capacity Per Capita



## **Economic Development Vision**





#### BioTech Innovation District

Establish Brooklyn Park BioTech Innovation District – estimated to bring 8,000 – 10,000 jobs

#### Workforce Development

Investment from DEED resources in workforce and economic development

### TIF/Value Capture Districts

LRT station, 1/4 mi zone, and pa

TIF district

Establish TIF/Value Capture districts to pay for critical infrastructure and drive private development



#### **Small Business**

Support to cities and nonprofit partners in developing small business centers, incubators, and other affordable commercial opportunities for small and BIPOC-owned businesses

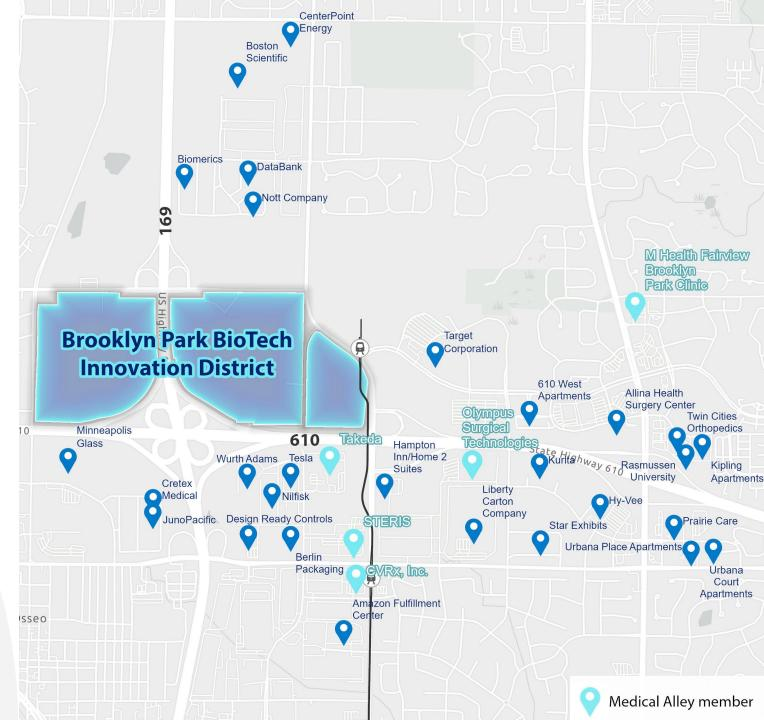
## **BioTech Innovation District**



The District will be nestled in the heart of Medical Alley, north of Hwy 610 and on either side of Hwy 169.



Planned stops for the METRO Blue Line Extension light rail transit project will expand access to and through the District.





## Establish TIF & Value Capture Districts



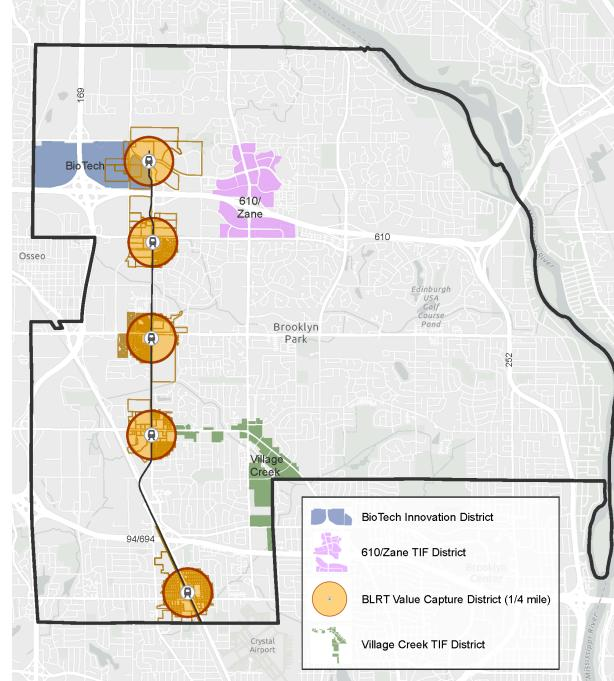
Value Capture districts along the path of planned METRO Blue Line Extension light rail transit stops



Proposed TIF Districts to stimulate housing and commercial development (BioTech, 610/Zane)



Proposed redevelopment and neighborhood revitalization (Village Creek)



This map is for general reference only. It is not for legal, engineering, or surveying use. Please contact the sources of the information if you desire more details. Data sources: City of Brooklyn Park, Hennepin County. Basemap source: ArcGIS Online. Map created on 1/30/2024.

## **Critical Investments**



## **Additional Testimony & Questions**









